

Shell Channel Pilot

8th Edition 2017 ISBN 978 184623 700 3





This supplement contains amendments and corrections sent in by a number of cruising yachtsmen and women, in addition to those culled from official sources such as Notices to Mariners.

Positions and waypoints

All positions and waypoints are to datum WGS84. They are included to help locating place, features and transits. Do not rely on them alone for safe navigation.

Bearings and lights

Any bearings are given in degrees True and from seaward. The characteristics of lights may be changed during the lifetime of this book and they should be checked against the latest edition of the UK Admiralty List of Lights.

Note Where lights have been modified in the text do please remember to alter them on the appropriate plan(s).

This supplement is cumulative and the latest information is marked in **blue**.

Erratum

IMPORTANT

The captions for all Tidal stream diagrams for Portland Bill on pages 147–9 relate incorrectly to HW Dover. This should be corrected in all instances to HW Plymouth.

The diagrams themselves are otherwise correct.

The implications of this are critical and should not be ignored.

Please see following pages

Page 27 River Stour entrance plan See amended plan.

Page 43 Brighton

Depths

Reports are in (May 2019) that depths are now even more restricted. One metre draught 2 hours either side of LW is the official version.

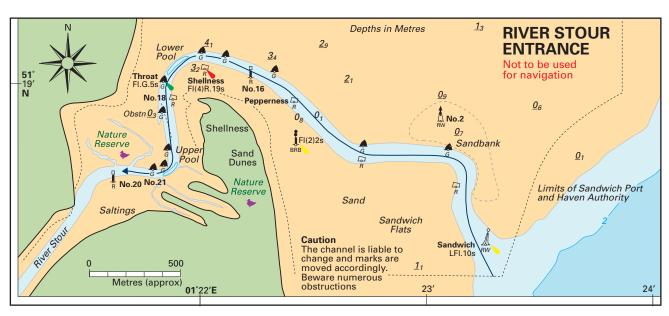
Page 296 Honfleur

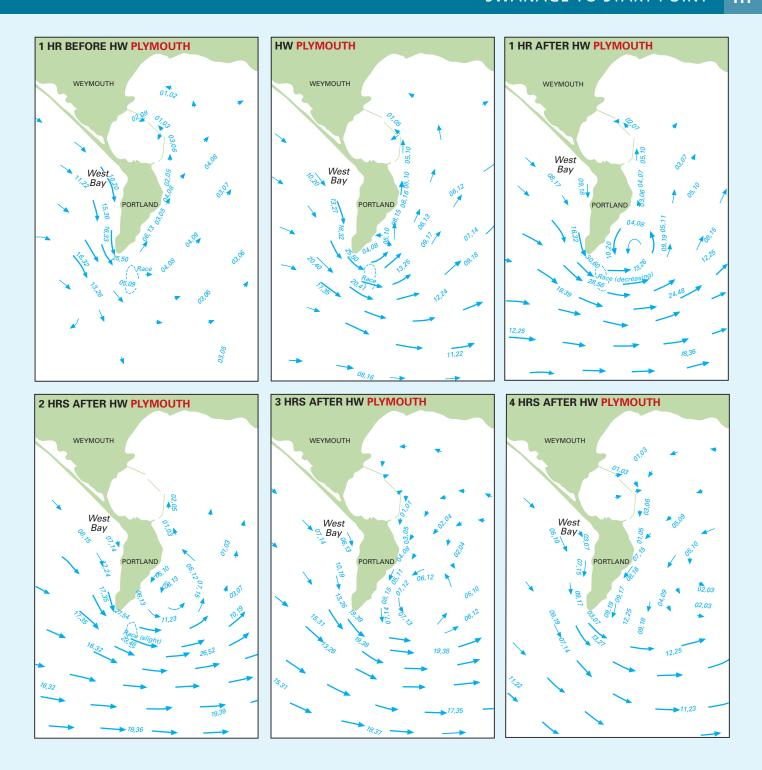
Lock access

Amend to HW+2 to HW. It is advisable to check with the lock keeper on VHF Ch17 prior to arrival.

Bridge

The road bridge now opens at 1530 but no longer at 1930.



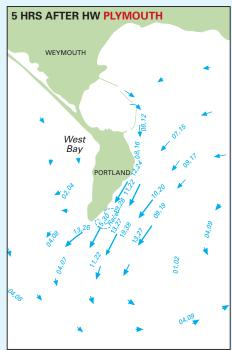


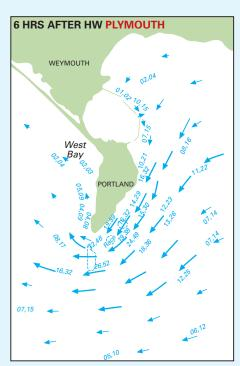
ERRATUM - IMPORTANT

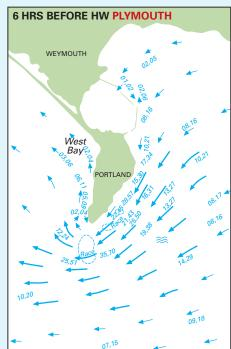
The captions for all Tidal stream diagrams for Portland Bill on pages 147–9 relate incorrectly to HW Dover. This should be corrected in all instances to HW Plymouth.

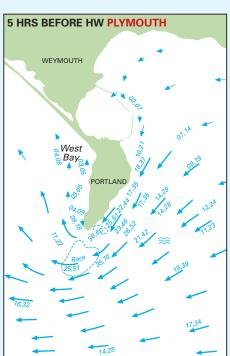
The diagrams themselves are otherwise correct.

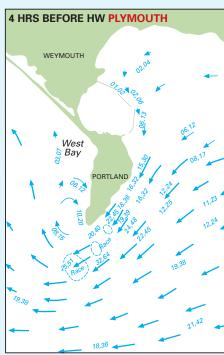
The implications of this are critical and should not be ignored

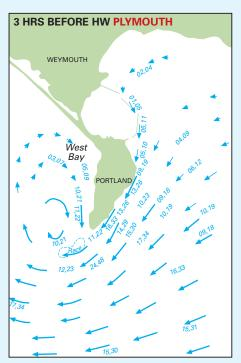






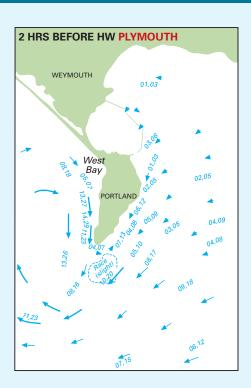








Clavell's Tower on Hen Cliff 21/2M west of Chapman's Pool



PORTLAND BILL TO HOPE'S NOSE

Chesil Beach has no dangers, other than being a notable lee shore in the prevailing SW wind. Indeed, apart from a number of well charted off-lying ledges and rocks, the whole of Lyme Bay is more or less clear outside the 10m contour. In calm weather, a cruise around its shoreline is rewarding. Otherwise the large bight is generally crossed from Portland to Torquay or Points South and West.

Golden Cap

A useful landmark 3M East of Lyme Regis and 3M West of Bridport. Golden Cap is a conical hill 187m high which has pronounced yellow cliffs at its summit. With the sun on them, these can be conspicuous from a long distance even in hazy weather.

Beer Head

This 130m-high headland is the last white cliff on the coast before chalk gives way to the red cliffs of Devon. It is surprisingly conspicuous when crossing Lyme Bay well offshore.



Golden Cap from the south



Beer Head from the anchorage

Note that two large mussel farms have been established approximately $3\frac{1}{2}$ and 8 miles SW of Beer Head. They are marked with Fl.Y.5s buoys. The inshore farm is extensive and has six buoys, the corners being lit. The outer has but two lit buoys and no further marks.

With the exception of headlands, Channel tidal streams are slacker west of Portland. This is far from the case on the French side, but in Britain, West-country sailors are less bound by its movements than their compatriots further East.

Hope's Nose

This prominent point forms the Northern corner of Torbay. From the southward, the 32m-high Ore Stone stands out conspicuously as a rather lop-sided cone. Passage between this and the Lead Stone closer inshore is perfectly safe. However, passing 'inside' the Lead Stone or Thatcher Rock immediately south of the point is not recommended. Thatcher is steep-to on its landward side, but a nasty ledge extends fully halfway towards it from Thatcher Point whose seaward end is unclear to all but those with local knowledge. The navigable gap is less than 100 yards and any distance saved insignificant.

Note also the unmarked 'Morris Rogue' (0.8m) ESE of the East Shag which can catch the unwary bound for Torquay from the east.



Sailing past the Lead Stone off Hope's Nose inside the more conspicuous Ore Stone